
REVISION OF THE 1978 LAKE O' THE PINES SHORELINE MANAGEMENT PLAN

Briefer: Cody Berry / Don Wiese Date: 8 May 2019, 9 May 2019 Location: Longview, and Jefferson, TX





MISSION / PEOPLE / TEAMWORK





WHAT IS A SHORELINE MANAGEMENT PLAN?

It is a plan that specifies rules and policy governing activities undertaken by private individuals on Federal land.

At Lake O' the Pines, activities generally include:

- Private boat docks
- Vegetation modification: mowing, underbrushing, pedestrian (foot) path
- Regulations revised in 1990, shoreline permits only issued to individuals/groups with legal access to public property



of Engineers



NATIONAL HISTORY OF SHORELINE MANAGEMENT AT CORPS LAKES

- Few rules in the early days (1950s and 60s)
- The need to have rules was recognized by the Corps and general public in the late 1960s
- Formal rules published in December 1974 as part of Title 36 of the Code of Federal Regulations (ER 1130-2-406)...copies are available for review.
- Originally called "Lakeshore Management", the name officially changed to "Shoreline Management" in 1990.



of Engineers

File Name: Ops Update Oct 2018.ppt

HISTORY OF SHORELINE MANAGEMENT AT LAKE O' THE PINES

- Original Shoreline Management Plan published in 1978... we have copies available.
- Very minor changes since originally published
- Docks were initially being removed by attrition
- Section 1134(d) of Public Law 99-662 in the late 1980's changed rules to allow docks to remain indefinitely if maintained
 - Current number of permitted docks <u>132</u>
 - Current number of vegetation modification permits <u>329</u>



US Army Corps

Shoreline Allocations – A Key Section In All Shoreline Management Plans

Four Possible Shoreline Allocations

- Limited Development Areas (LDA)
 - Areas where private activities such as docks and limited vegetation modification are allowed
 - Current SMP includes <u>22</u> LDAs
- Public Recreation Areas
 - Private activities not allowed in or near these areas
- Protected Shoreline Areas
 - Protected for wildlife habitat, aesthetics, or shoreline characteristics not conducive to development
- Prohibited Access Areas
 - Areas such as the dam, spillway, water intakes, or other operational features where private activities are prohibited

(See ER 1130-2-406 for full definitions)




of Engineers



Examples of Shoreline Allocations

Limited Development Area





Public Recreation Area





Why Revise the Shoreline Management Plan?

- Revision needed to incorporate changes in public law since 1978
- Evaluate shoreline allocations
- Evaluate dock construction standards
- Must insure that the SMP is compatible with the Lake O' the Pines Master Plan which was just revised and approved in February 2019





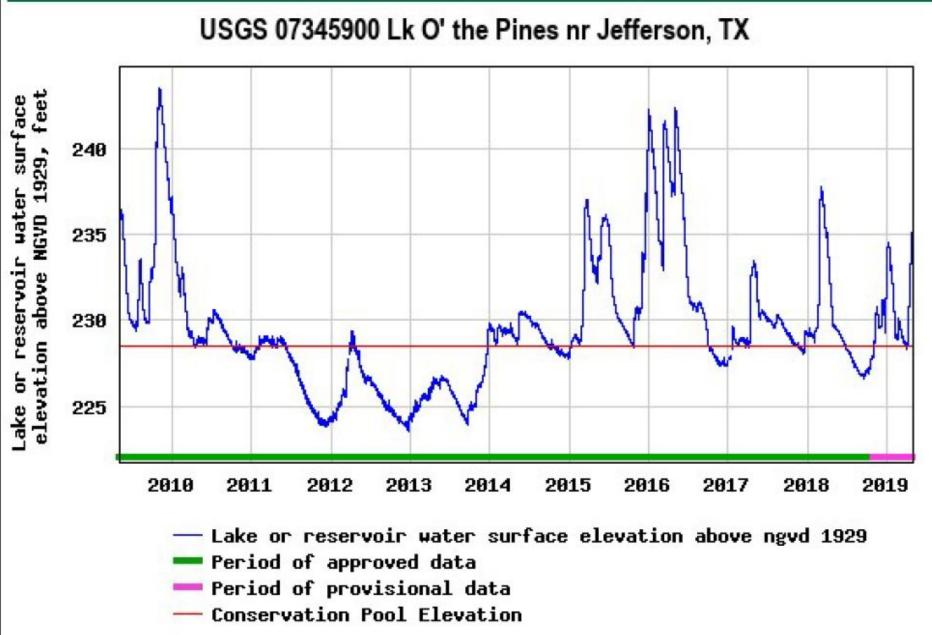
What can change in the revision?

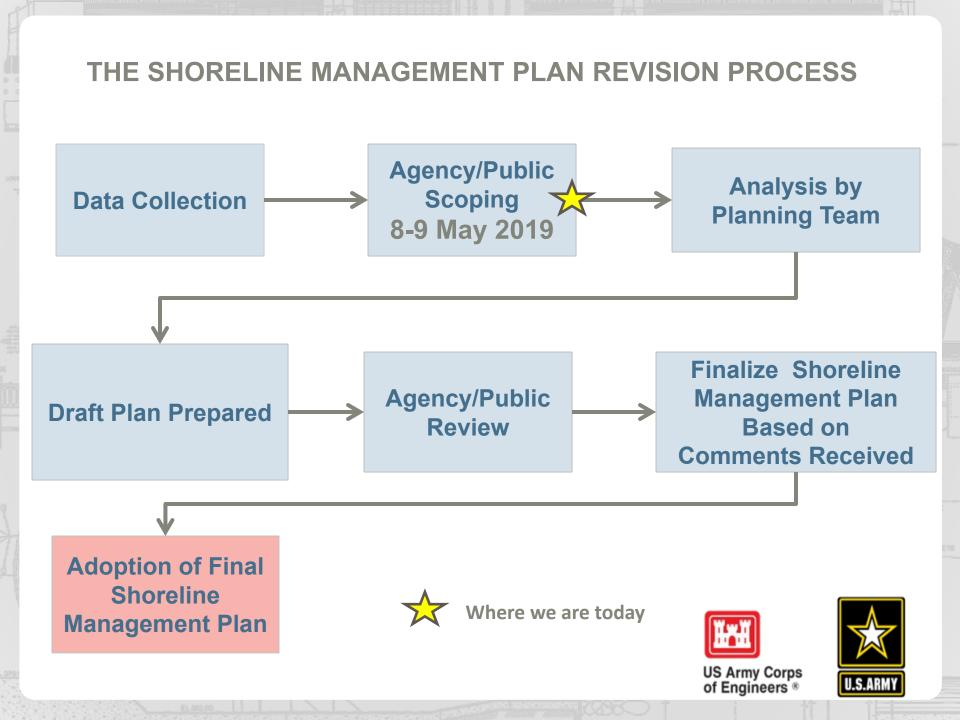
- Shoreline Allocations
- Dock construction standards (existing and new docks)
- Standards for electric lines serving docks
- Community dock standards
- Vegetation modification standards



File Name

≥USGS





Contact / Information

- Rhonda Fields, CESWF-PEC-TM, U.S. Army Corps of Engineers, Fort Worth District, 819 Taylor Street, Fort Worth, Texas 76102 <u>CESWF-OD-LP@usace.army.mil</u>
- <u>https://www.swf.usace.army.mil/About/Lakes-and-Recreation-Information/Shoreline-Management-Plan/</u>





How can I participate?

- Attend meetings
- Review maps
- Ask questions
- Provide written comments





The End

Thank you for participating